

Staff Report for Decision

File Number: DP001164

DATE OF MEETING November 4, 2019

AUTHORED BY CALEB HORN, PLANNER, CURRENT PLANNING SECTION

SUBJECT DEVELOPMENT PERMIT APPLICATION NO. DP1164 – 560 THIRD

STREET

OVERVIEW

Purpose of Report

To present for Council's consideration, an amendment to Development Permit No. DP1126 to reduce the required number of parking spaces for a mixed-use development at 560 Third Street.

Recommendation

That Council issue Development Permit No. DP1164 at 560 Third Street to vary the City of Nanaimo "Off-Street Parking Regulations Bylaw 2018 No. 7266" to reduce the required number of parking spaces from 216 to 188.

BACKGROUND

A development permit application, DP1164, was received from Third Street Nanaimo Holdings Ltd., to amend the previously issued DP1126 and vary the provisions of the City of Nanaimo "Off-Street Parking Regulations Bylaw 2018 No. 7266" (the "Parking Bylaw") in order to reduce the required amount of parking for a mixed-use development.

Development Permit No. DP1126, for a mixed residential and commercial project, was previously approved by Council on 2019-JUL-08. The development consists of two 4-storey buildings with a total of 181 residential rental units and a ground-level commercial space of 551m^2 in one of the two buildings. This development was approved with a variance to allow a shared parking reduction for 188 parking spaces. A shared parking reduction is an option available to mixed-use developments where 80% of the parking provided is unassigned and accessible to both residential and commercial users. Upon further analysis, the applicant has determined that providing unassigned parking is not desirable for this project, so they can no longer utilize the shared parking reduction. Instead, an amendment to the development permit is required to vary the number of required parking spaces to reflect what was previously approved through DP1126.

Subject Property and Site Context

Zoning	COR2 – Mixed Use Corridor
Location	The subject property is bounded by Third Street to the south, Lambert Street to the west, and Howard Avenue to the east.
Total Lot Area	1.26ha
Official Community Plan (OCP)	Map 1 – Future Land Use Designation - Corridor



The property is surrounded by residential uses, including single residential dwellings to the north and west, and townhouses across Howard Avenue to the east. To the south, on the other side of Third Street, are single residential dwellings and a new development under construction at 525 Third Street containing student housing, multi-family units / townhouses, and ground-level commercial units along Third Street.

DISCUSSION

The mixed-use development will include 188 parking spaces, with 170 spaces allocated for residential use (including visitor parking) and 18 spaces allocated for commercial use. The commercial parking spaces will be nearest to the commercial retail unit.

Proposed Variance

The Parking Bylaw requires a minimum of 216 parking spaces for the proposed development. The proposed number of parking spaces is 188; a variance of 28 spaces.

The applicant is proposing to provide the same number of parking spaces as previously approved, but is requesting an amendment to the development permit to vary the required number of parking spaces instead of utilizing a shared parking reduction. With the parking now proposed to be fully assigned to commercial and residential units rather than 80% unassigned shared commercial and residential parking, the development is no longer eligible for a shared parking reduction.

The City of Nanaimo Policy for Consideration of a Parking Variance (the "Parking Variance Policy"), which was endorsed by Council in 2018, outlines considerations for the evaluation of a parking variance, such as location criteria and proximity to a mobility hub and transit services. The applicant has provided rationale demonstrating how they can address these considerations. Some of the rationale points include:

- Of the 181 residential units proposed, 155 will be micro-suites, studio suites, or one-bedroom suites. Given the proximity of the site to Vancouver Island University and the nature of purpose-built rental developments, the applicant anticipates many of the future tenants will be university students and that there will be a lower level of vehicle ownership and parking demand.
- By providing assigned parking, residents with vehicles will not need to search for an available parking stall each time they arrive.
- Increasing the amount of surface parking on the site would reduce the landscape buffer and transition to neighbouring properties to the north. This landscape buffer is proposed to include fruit trees, as encouraged by the Harewood Neighbourhood Plan.
- New on-street parking will be constructed on Third Street as part of this development, providing additional parking options for the commercial use immediately adjacent to the site.
- The subject property is located within the Corridor future land-use designation of the OCP and is located within a 600m buffer of the VIU mobility hub identified by the Nanaimo Transportation Master Plan. Public transit stops are located along Third Street and Howard Avenue, near the site.



As there is no change to the amount of parking as previously approved, and given the access to transit, proximity to Vancouver Island University, and the small size of the majority of units, no negative impacts are anticipated. Staff support the proposed development permit amendment.

SUMMARY POINTS

- Development Permit Application No. DP1164 proposes to amend previously issued DP1126 to vary the "Off-Street Parking Regulations Bylaw 2018 No. 7266" to reduce the required number of parking spaces from 216 to 188 for a mixed-use development at 560 Third Street.
- The applicant is proposing to provide the same number of parking spaces as
 previously approved, but is requesting an amendment to the development permit to
 vary the required number of parking spaces instead of utilizing unassigned shared
 commercial and residential parking for a shared parking reduction.
- Staff support the proposed development permit amendment.

ATTACHMENTS

ATTACHMENT A: Permit Terms and Conditions

ATTACHMENT B: Location Plan ATTACHMENT C: Site Plan ATTACHMENT D: Aerial Photo

Submitted by:

Concurrence by:

Lainya Rowett Manager, Current Planning Jeremy Holm, Director, Development Approvals, on behalf of Dale Lindsay, General Manager, Development Services

ATTACHMENT A PERMIT TERMS AND CONDITIONS

TERMS OF PERMIT

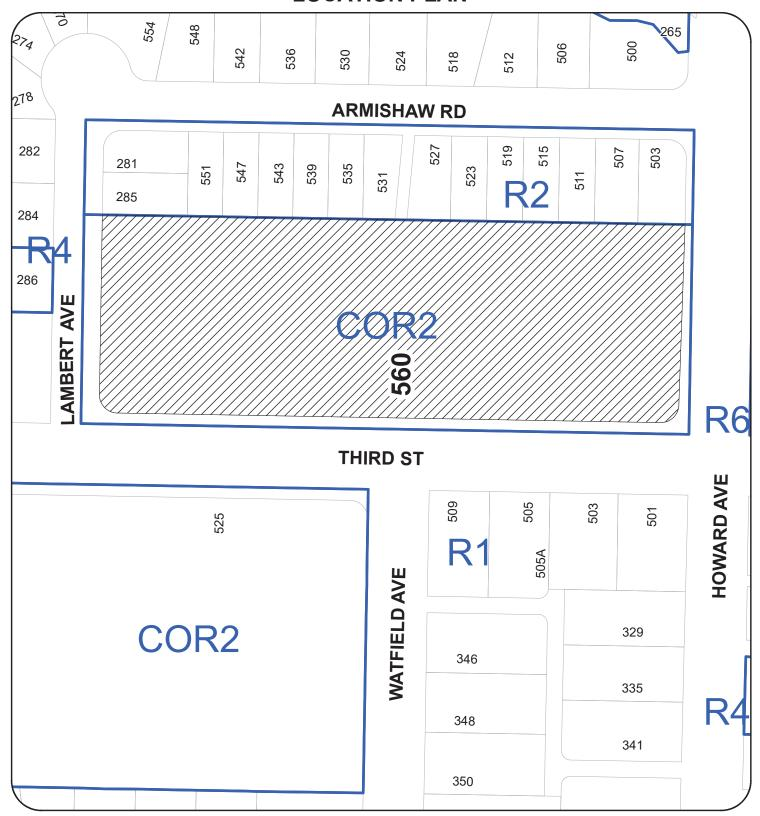
"City of Nanaimo Off-Street Parking Regulations Bylaw 2018 No. 7266" is varied as follows:

1. Section 7.1 – Multiple Family Dwelling Parking Table and Section 7.2 – All Other Uses Parking Table – to reduce the required number of parking spaces from 216 to 188 for a mixed use development at 560 Third Street.

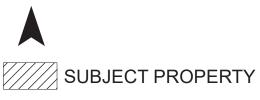
CONDITIONS OF PERMIT

1. The subject property shall be developed in accordance with the Site Plan, prepared by Wensley Architecture Ltd., received 2019-OCT-17, as shown on Attachment C.

ATTACHMENT B LOCATION PLAN



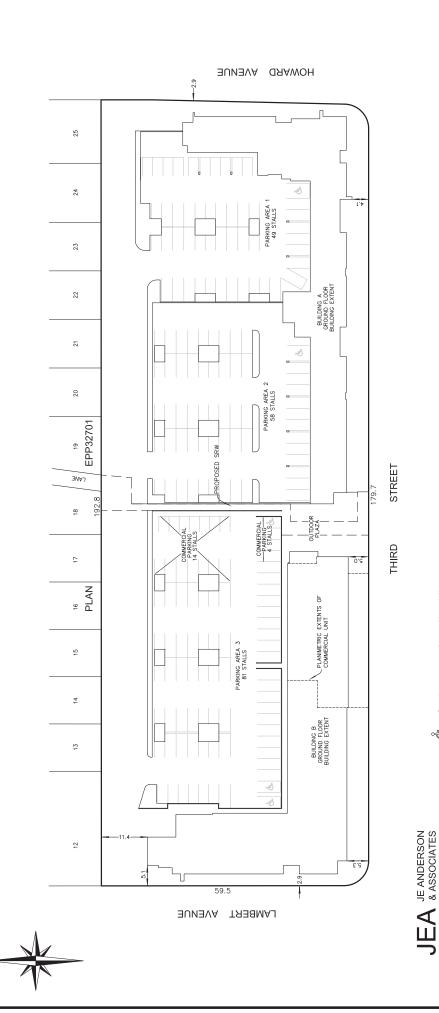
DEVELOPMENT PERMIT NO. DP001164 LOCATION PLAN



Civic: 560 THIRD STREET Legal Description: SECTION 33, RANGE 6, SECTION 1 NANAIMO DISTRICT, PLAN 630

EXCEPT PART IN PLAN EPP32701

ATTACHMENT C SITE PLAN



203 - 177 WELD ST., PO BOX 247 PARKSVILLE, B.C. v9P 2C4 TEL 248-5755 parksville@jeanderson.com SURVEYORS AND ENGINEERS

PROPOSED PARKING STALLS PLAN SHOWING

SECTION 33, RANGE 6, SECTION1, NANAIMO DISTRICT, PLAN 630.

THIRD STREET NANAIMO HOLDINGS LTD. PREPARED FOR

PID 008-745-854

REVISION: 1 OUR FILE: 89129-2

Denotes an accessible parking stall

The Intended plot size of this plan is 432mm in width by 280mm in height (B size) when plotted at a scale of 1:600

This Plan has been Prepared in Accordance with the Professional Reference Manual and is Certified Correct this 16th Day of October, 2019. This sketch has been prepared for building location purposes and does not constitute a redefinition of the legal boundaries hereon described. © Copyright 2019 J.L. Anderson & Associates. All rights reserved. De person may copy, reproduce, transmit or after this document in whole or in part without the consent of the signatory.

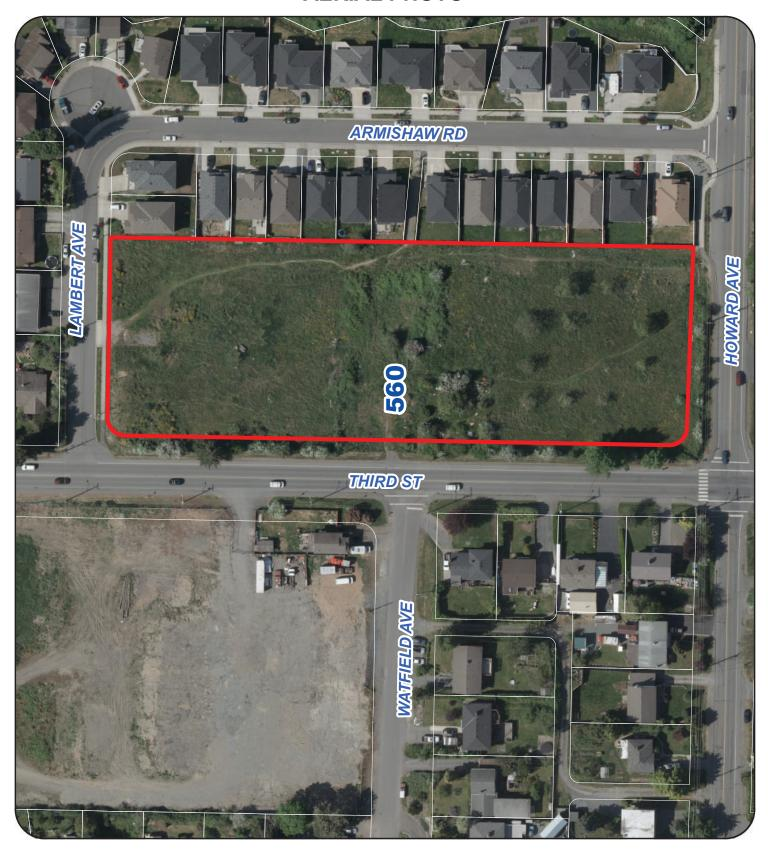


Digitally signed by Guy Fletcher IPFRSQ Date: 2019.10.16 14:35:04 -07'00'

his document is not valid unless digitally signed.



ATTACHMENT D AERIAL PHOTO





DEVELOPMENT PERMIT NO. DP001164